

CLEVE HILL SOLAR PARK

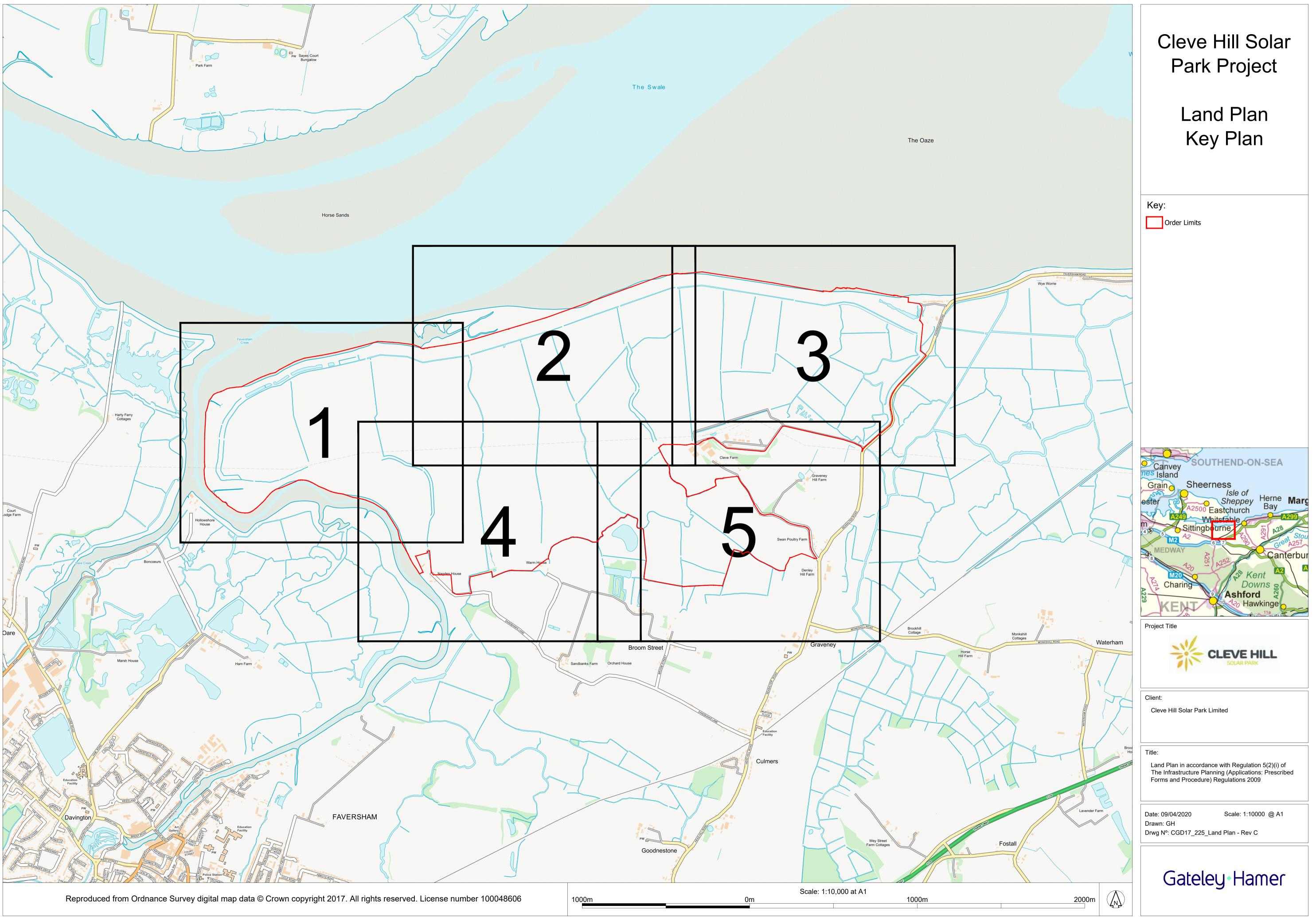
LAND PLAN

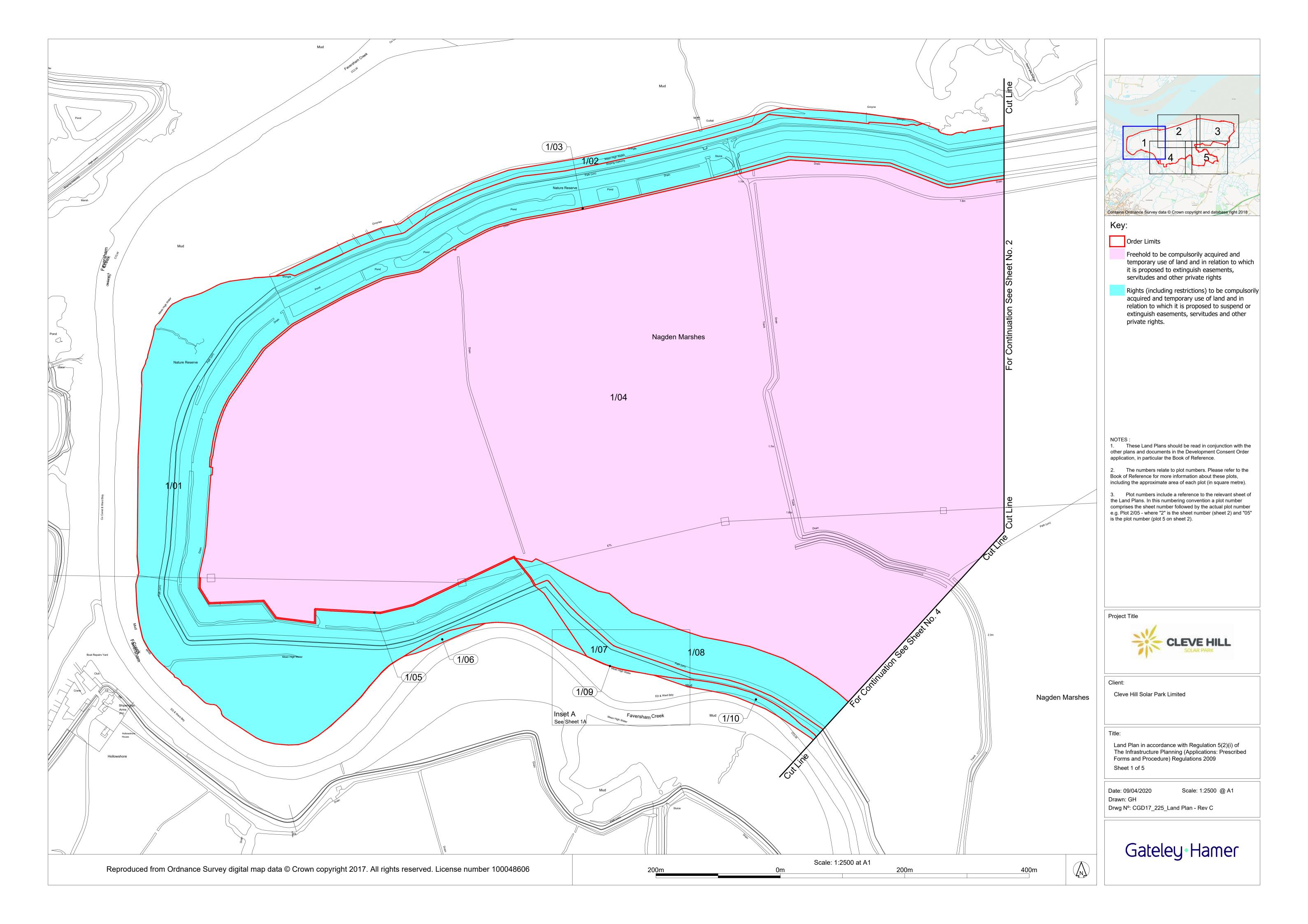
April 2020 Revision C

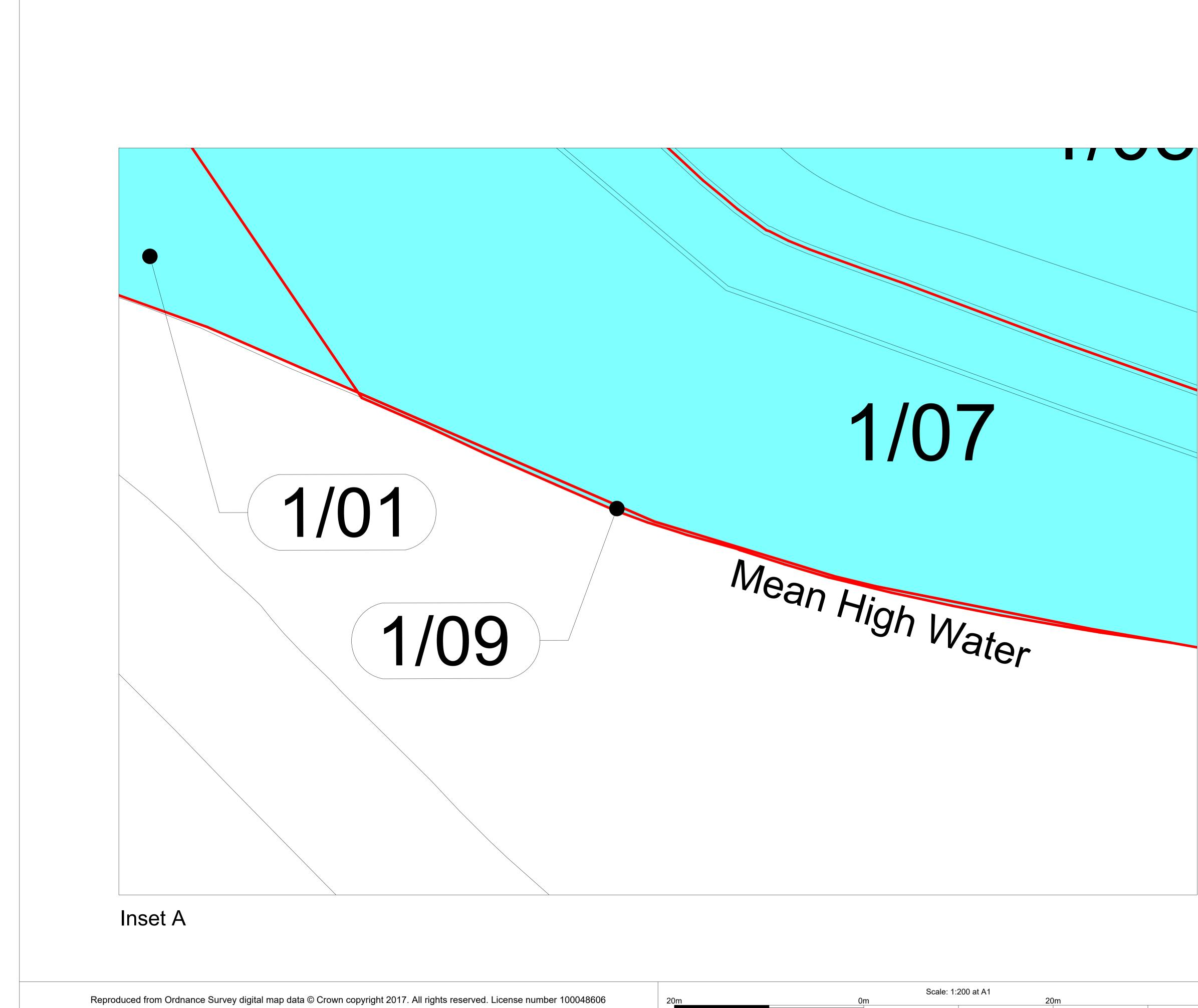
Document Reference: 2.1 Submitted: Post-Examination

www.clevehillsolar.com







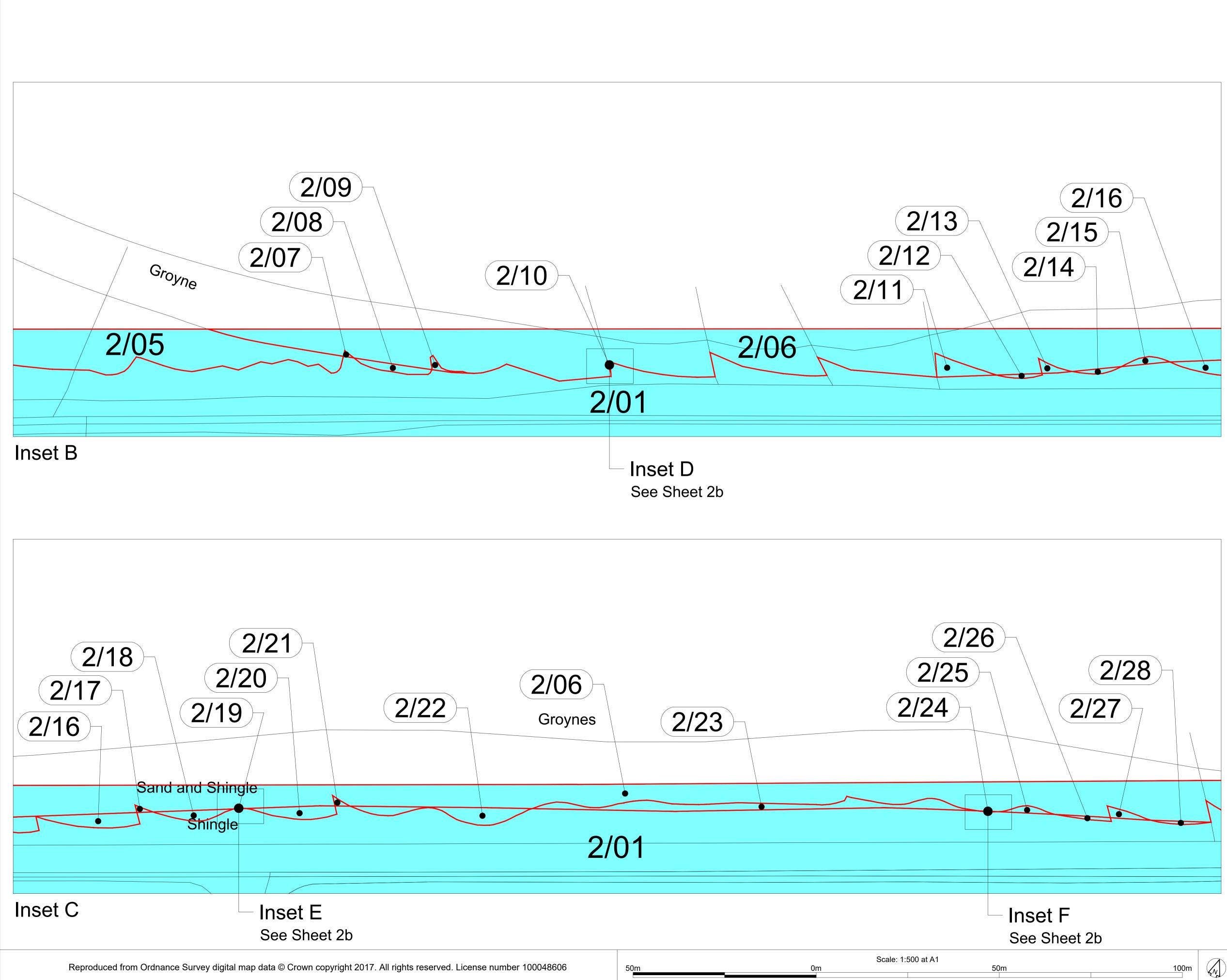


	The second secon	
Key: Or Fri te it	rder Limits reehold to be compulsorily acquired an emporary use of land and in relation to is proposed to extinguish easements, ervitudes and other private rights	d
Rig ac re ex	ights (including restrictions) to be com cquired and temporary use of land and elation to which it is proposed to suspe xtinguish easements, servitudes and o rivate rights.	in I in I ind or
other plan application 2. The Book of Re including t 3. Plo the Land F comprises e.g. Plot 2	tese Land Plans should be read in conjunction v is and documents in the Development Consent n, in particular the Book of Reference. The numbers relate to plot numbers. Please refer Reference for more information about these plots the approximate area of each plot (in square me of numbers include a reference to the relevant s Plans. In this numbering convention a plot num s the sheet number followed by the actual plot n 2/05 - where "2" is the sheet number (sheet 2) a c number (plot 5 on sheet 2).	Order to the s, etre). heet of per umber
Project Tit	itle	
	CLEVE HILL SOLAR PARK	
Client: Cleve H	Hill Solar Park Limited	
The Infr	lan in accordance with Regulation 5(2)(i) d rastructure Planning (Applications: Prescr and Procedure) Regulations 2009 1a of 5	
Date: 09/0 Drawn: G Drwg Nº:	U	
	Sateley•Hamer	-

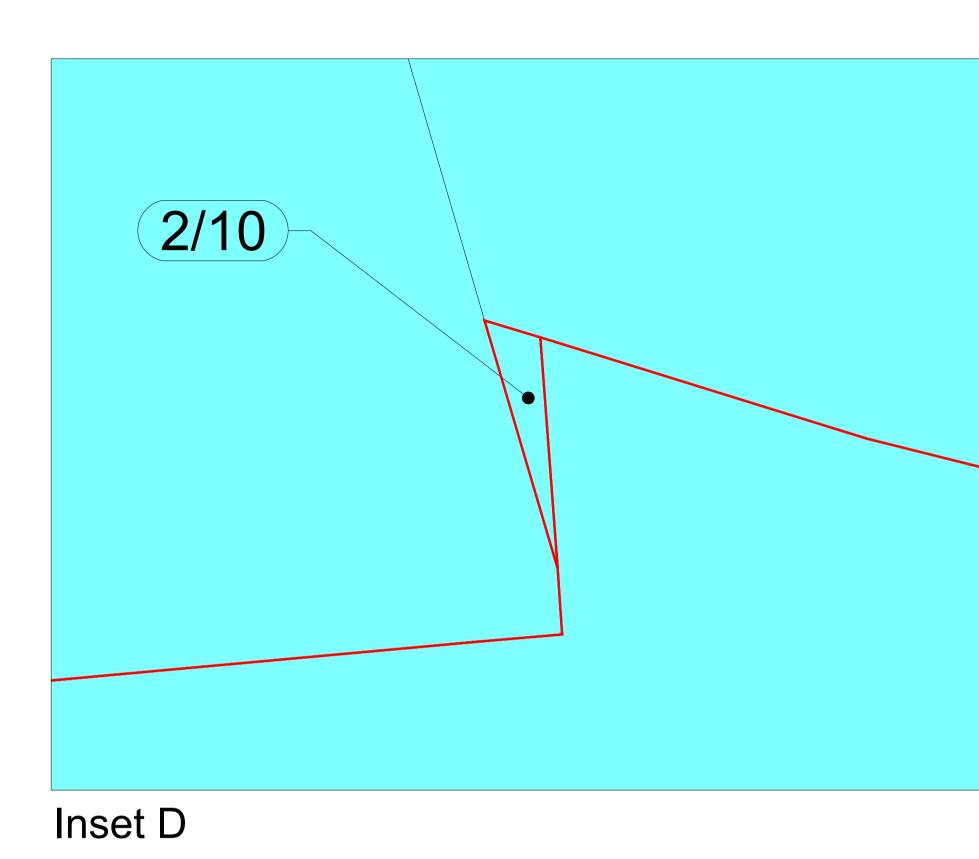
40m

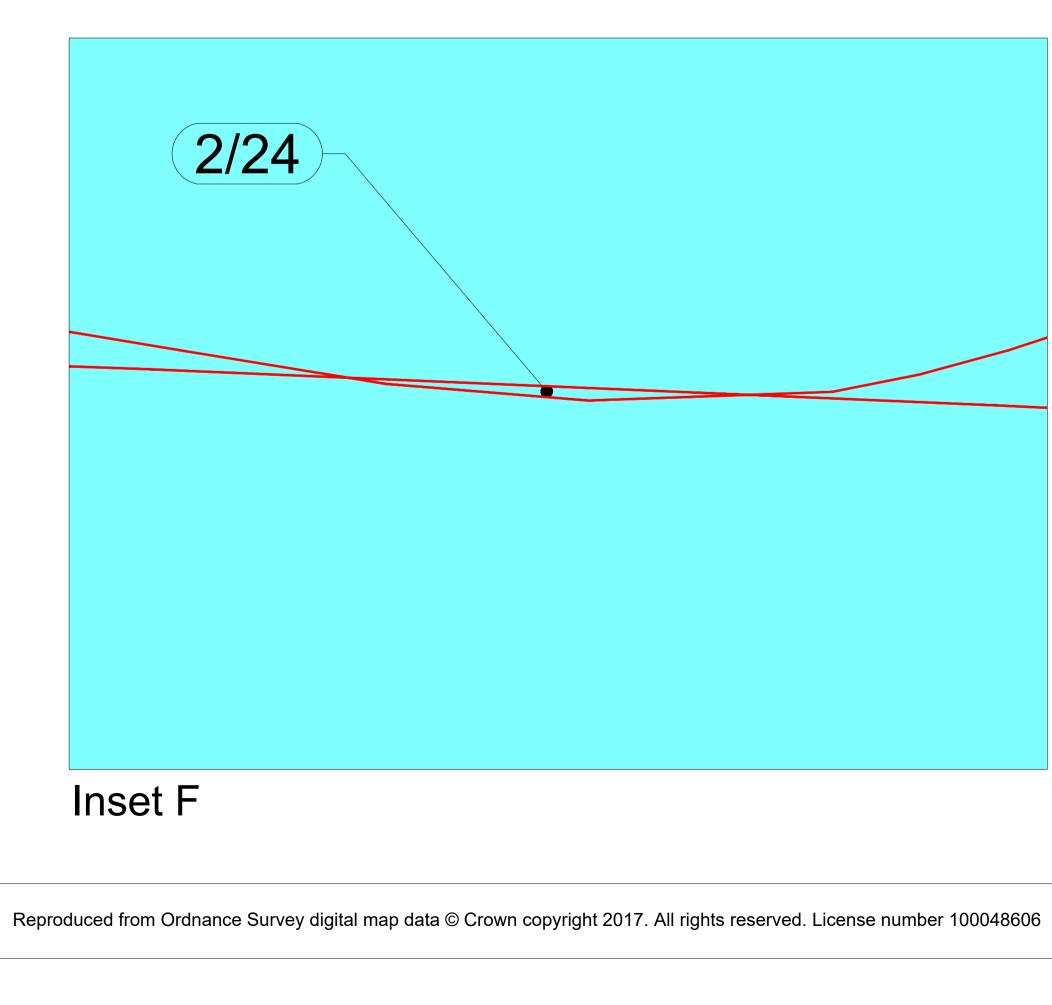
(N)

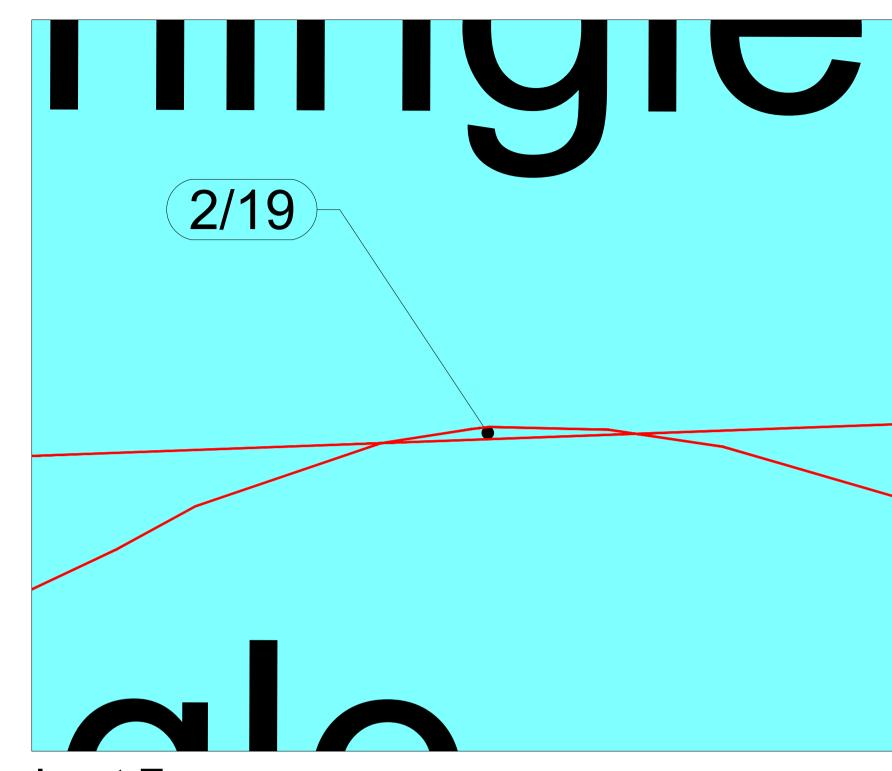




Contains Ordnance Survey data © Crown copyright and database right 2018 Key: Order Limits Freehold to be compulsorily acquired and temporary use of land and in relation to which it is proposed to extinguish easements, servitudes and other private rights Rights (including restrictions) to be compulsorily acquired and temporary use of land and in relation to which it is proposed to suspend or extinguish easements, servitudes and other private rights. NOTES : 1. These Land Plans should be read in conjunction with the other plans and documents in the Development Consent Order application, in particular the Book of Reference. 2. The numbers relate to plot numbers. Please refer to the Book of Reference for more information about these plots, including the approximate area of each plot (in square metre). Plot numbers include a reference to the relevant sheet of the Land Plans. In this numbering convention a plot number comprises the sheet number followed by the actual plot number e.g. Plot 2/05 - where "2" is the sheet number (sheet 2) and "05" is the plot number (plot 5 on sheet 2). Project Title **CLEVE HILL** -Client: Cleve Hill Solar Park Limited Title: Land Plan in accordance with Regulation 5(2)(i) of The Infrastructure Planning (Applications: Prescribed Forms and Procedure) Regulations 2009 Sheet 2a of 5 Date: 09/04/2020 Scale: 1:500 @ A1 Drawn: GH Drwg №: CGD17_225_Land Plan - Rev C Gateley Hamer



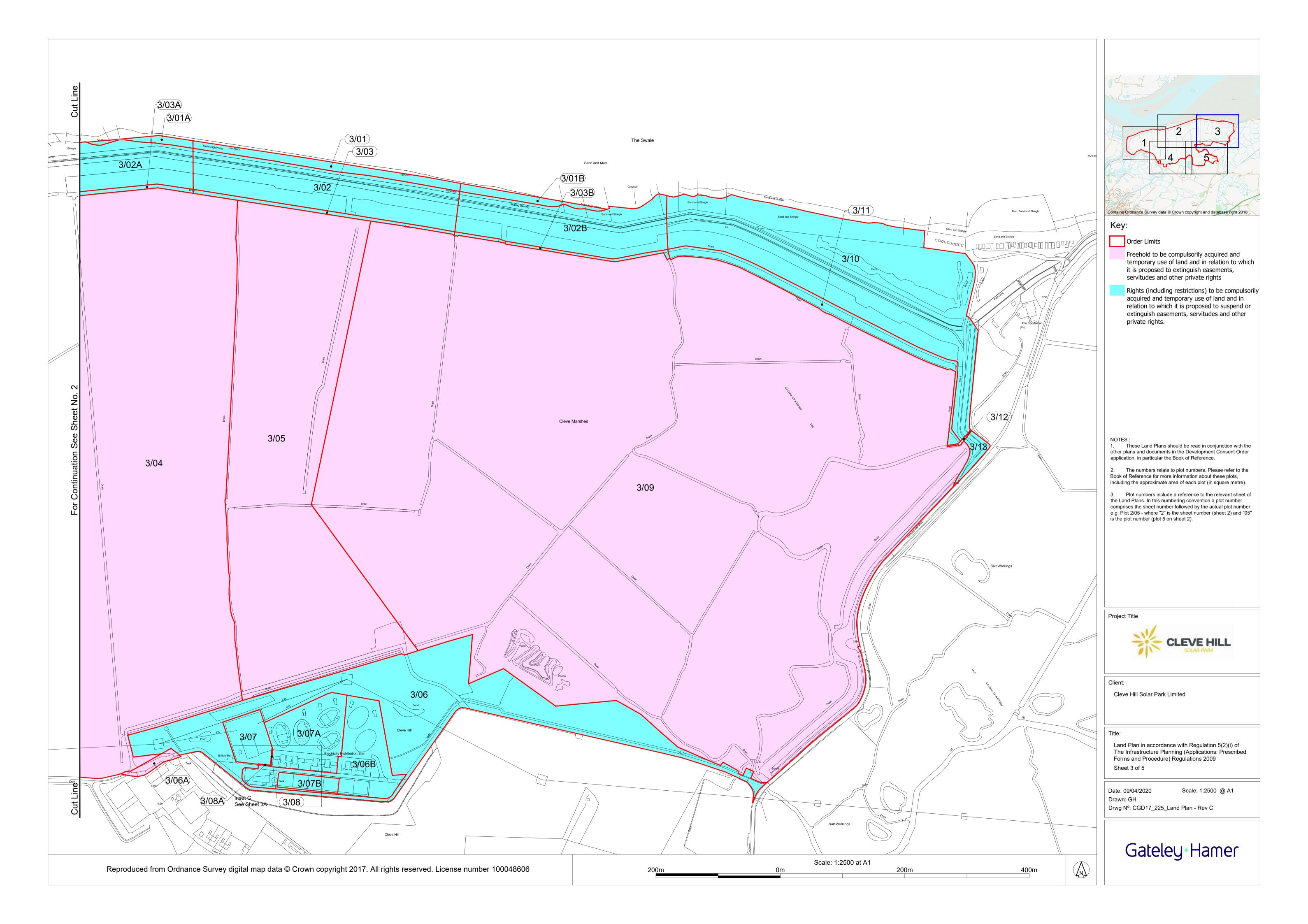




Inset E

North Contraction of the second secon
the second secon
Key: Order Limits Freehold to be compulsorily acquired and
temporary use of land and in relation to which it is proposed to extinguish easements, servitudes and other private rights
Rights (including restrictions) to be compulsorily acquired and temporary use of land and in relation to which it is proposed to suspend or extinguish easements, servitudes and other private rights.
NOTES : 1. These Land Plans should be read in conjunction with the other plans and documents in the Development Consent Order application, in particular the Book of Reference.
 The numbers relate to plot numbers. Please refer to the Book of Reference for more information about these plots, including the approximate area of each plot (in square metre). Plot numbers include a reference to the relevant sheet of the Land Plans. In this numbering convention a plot number comprises the sheet number followed by the actual plot number e.g. Plot 2/05 - where "2" is the sheet number (sheet 2) and "05" is the plot number (plot 5 on sheet 2).
Project Title
Client: Cleve Hill Solar Park Limited
Title: Land Plan in accordance with Regulation 5(2)(i) of The Infrastructure Planning (Applications: Prescribed Forms and Procedure) Regulations 2009 Sheet 2b of 5
Date: 09/04/2020 Scale: 1:50 @ A1 Drawn: GH Drwg Nº: CGD17_225_Land Plan - Rev C
Gateley•Hamer







O T And
The test
Contains Ordnance Survey data © Crown copyright and database right 2018
Order Limits Freehold to be compulsorily acquired and
temporary use of land and in relation to which it is proposed to extinguish easements, servitudes and other private rights
Rights (including restrictions) to be compulsorily acquired and temporary use of land and in relation to which it is proposed to suspend or extinguish easements, servitudes and other
private rights.
NOTES : 1. These Land Plans should be read in conjunction with the other plans and documents in the Development Consent Order application, in particular the Book of Reference.
2. The numbers relate to plot numbers. Please refer to the Book of Reference for more information about these plots, including the approximate area of each plot (in square metre).
3. Plot numbers include a reference to the relevant sheet of the Land Plans. In this numbering convention a plot number comprises the sheet number followed by the actual plot number
e.g. Plot 2/05 - where "2" is the sheet number (sheet 2) and "05" is the plot number (plot 5 on sheet 2).
Project Title
CLEVE HILL
Client: Cleve Hill Solar Park Limited
Title:
Land Plan in accordance with Regulation 5(2)(i) of The Infrastructure Planning (Applications: Prescribed Forms and Procedure) Regulations 2009 Sheet 3a of 5
Date: 09/04/2020 Scale: 1:250 @ A1 Drawn: GH
Drwg №: CGD17_225_Land Plan - Rev C
Gatalou Hamor
Gateley•Hamer

50m

